

Court's Ex. 098

Case #_37-2017-00010073-cu-Bc-cTL

Rec'd _____

Dept. C-73 Clk. _____

May 19, 2017

SENT VIA EMAIL TO: abhay@techne-us.com

Abhay Schweitzer Techne 3956 30th Street San Diego, CA 92104

Subject: Federal Blvd MMCC Assessment Letter; Project No. 520606; Internal Order No.

24007070; Encanto Neighborhoods

Dear Mr. Schweitzer:

The Development Services Department has completed the initial review of the project referenced above, and described as:

 A Process Three Conditional Use Permit to demolish an existing structure and construct a new, 1,955-square-foot, building for the operation of a Medical Marijuana Consumer Cooperative (MMCC) on a site located at 6176 Federal Boulevard in the CO-2-1 Zone within the Encanto Neighborhoods Community Plan Area.

City staff has been informed that the project site has been sold. In order to continue the processing of your application, with your project resubmittal, please provide a new Grant Deed, updated Ownership Disclosure Statement, and a Change of Financial Responsible Party Form if the Financial Responsible Party has also changed.

Enclosed is a Cycle Issues Report (Enclosure 1), which contains review comments from staff representing various disciplines. The purpose of this assessment letter is to summarize the significant project issues and identify a course of action for the processing of your project.

If any additional requirements should arise during the subsequent review of your project, we will identify the issue and the reason for the additional requirement. To resolve any outstanding issues, please provide the information that is requested in the Cycle Issues Report. If you choose not to provide the requested additional information or make the requested revisions, processing may

Page 2 Abhay Schweitzer May 19, 2017

continue. However, the project may be recommended for denial if the remaining issues cannot be satisfactorily resolved and the appropriate findings for approval cannot be made.

The Development Services Department will generally formulate a formal recommendation for your project subsequent to completion of the following milestones: 1) After the City Council recognized Community Planning Group has provided a formal project recommendation; 2) After all City staff project-review comments have been adequately addressed; and 3) During the final stages of the environmental review process.

As your Development Project Manager, I will coordinate all correspondence, emails, phone calls, and meetings directly with the applicants assigned "Point of Contact." You have been designated as the Point of Contact for this project. Please notify me should the Point of Contact change while I am managing this project.

I. REQUIRED APPROVAL/FINDINGS:

Required Approval: Your project as currently proposed requires a Process Three, Conditional Use Permit (CUP) for the proposed Medical Marijuana Consumer Cooperative pursuant to San Diego Municipal Code Section 126.0303(a). The decision to approve, conditionally approve, or deny the project will be made by the Hearing Officer with appeal rights to the Planning Commission.

Please be advised that on February 22, 2017, City Council adopted Ordinance No. O-20793 approving amendments to the Land Development Code and the Local Coastal Program, replacing the MMCC use with a new retail sales use, Marijuana Outlet. The Ordinance adopted by City Council also allows this use in the CO-2-1 Zone. Your project was deemed complete on March 13, 2017, prior to April 12, 2017, the effective date of the Ordinance. With your resubmittal, please provide written confirmation that you wish to process this application under the current regulations, and your request is for a CUP for Marijuana Outlet.

Required Findings: In order to recommend approval of your project, certain findings as outlined below must be substantiated in the record. Consider each finding as a question and provide the responses to each by answering each question specifically. Please provide your draft findings on a CD-ROM diskette in a word.docx format with your next submittal.

Conditional Use Permit - Section 126.0305

- (a) The proposed development will not adversely affect the applicable land use plan;
- (b) The proposed development will not be detrimental to the public health, safety, and welfare:

- (c) The proposed development will comply with the regulations of the Land Development Code including any allowable deviations pursuant to the Land Development Code; and
- (d) The proposed use is appropriate at the proposed location.
- **II. SIGNIFICANT PROJECT ISSUES:** The significant project issue is summarized below. Resolution of this issue could affect your project. Additional explanation is provided in the Cycle Issues Report.

<u>Separation Requirement</u> – The project site is within 100 feet of residential zoned properties, the RS-1-7 Zone. Per SDMC Section 141.0504(a) (2), Marijuana Outlets shall maintain a separation of 100 feet from a residential zone. The project proposes a +10-foot public right-of-way dedication, which appears to be more than what can be accepted by the City. LDR-Engineering has indicated that staff will not support any dedication in excess of the standard requirement. Please be advised that unless it can be demonstrated that the project complies with this separation requirement, City staff must recommend denial of this application.

OPTIONS:

- If you disagree with the staff finding above that your project site is disqualified from consideration due to its location within 100 feet of a residential zone, you may submit evidence for staff reevaluation. Please note that all staff labor hours expended to reevaluate your project application will be charged against your project's deposit account;
- 2. You may withdraw your application. Please note that all funds remaining in your deposit account will be refunded; or
- 3. You may formally request that staff continue to process your project regardless of the fact that the San Diego Municipal Code prohibits this use at this site. Continuation of the processing of your application will require further staff review and ultimately a decision pursuant to a noticed public hearing with a staff recommendation of DENIAL. Please note that all staff labor hours expended to continue the processing of your project application will be charged against your project's deposit account, and that additional funds may be necessary to continue the processing effort.
- **III. STUDIES/REQUIRED REPORTS:** A number of documents have been identified as necessary to the project's review. Reference the attached Submittal Requirements Report (Enclosure 2).
- **IV. PROJECT ACCOUNT STATUS:** Our current accounting system does not provide for real-time information regarding account status and majority of the recent City staff charges have not

been posted on the account; however, our latest data indicates you have approximately \$3,076.00 remaining in your deposit account.

During the processing of your project, your application's Financially Responsible Party will continue to receive monthly statements with the break-down of staff charges to your account. The minimum balance required for your application is \$5,000.00, https://www.sandiego.gov/sites/default/files/dsdib503.pdf. To avoid project delays due to insufficient account funds, please ensure that your deposit account maintains the minimum account balance at all times.

For your convenience, deposits can be made anytime online through Open DSD, http://www.sandiego.gov/development-services/opendsd/, and by entering your project number in the "Project ID" field, http://opendsd.sandiego.gov/web/invoices/ or the invoice number, http://opendsd.sandiego.gov/web/invoices/ or in person at the Cashier, located on the 3rd Floor of the Development Services Center.

- V. TIMELINE: Upon your review of the attached Cycle Issues Report, you may wish to schedule a meeting with staff and your consultants prior to resubmitting the project. Please contact me if you wish to schedule a meeting with staff. During the meeting, we will also focus on key milestones that must be met in order to facilitate the review of your proposal and to project a potential timeline for a hearing date. Your next review cycle should take approximately 18 business days to process.
- VI. **RESUBMITTALS/NEXT STEPS:** Resubmittals are done on a walk-in basis. Please check in on the third floor of the Development Service Center (1222 First Avenue). Please be prepared to provide the following:
 - A. <u>Plans and Reports</u>: Provide the number of sets of plans and reports as shown on the attached Submittal Requirements Report. The plans should be folded to an approximate $8 \% \times 11$ inch size.
 - B. Response to Cycle Issues Report: Prepare a cover letter that specifically describes how you have addressed each of the issues identified in the Cycle Issues Report and any issues identified in this cover letter, if applicable. Or, you may choose to simply submit the Cycle Issues Report, identifying within the margins how you have addressed the issue. If the issue is addressed on one or more sheets of the plans or the reports, please reference the plan, sheet number, report or page number as appropriate. If it is not feasible to address a particular issue, please indicate the reason. Include a copy of this Assessment Letter, Cycle Issues Report and your response letter if applicable, with each set of plans.
 - C. California Environmental Quality Act (CEQA) Fees:

<u>San Diego County Clerk Fee:</u> The San Diego County Clerk now requires \$50.00 to post the required public notice informing the public that a draft environmental document has been

prepared. A check made out to the San Diego County Clerk for this amount will be required <u>prior to the distribution</u> of the draft environmental document for public review.

If your project is determined to be Exempt from the provisions of the California Environmental Quality Act (CEQA); a Notice of Exemption (NOE) will be filed with the County Clerk after your project approval and all appeal periods have been exhausted. The County requires a \$50 documentary handling fee to file a CEQA NOE. Prior to scheduling your project for a decision, a check payable to the "San Diego County Clerk" in the amount of \$50 must be forwarded to my attention. Please include your project number on the check. A receipt for this fee and a copy of the NOE will be forwarded to you after the 30-day posting requirement by the County Clerk.

NOTE: New California Environmental Quality Act (CEQA) document filing fees, effective Jan. 1, 2017, can be accessed via the following link: https://www.wildlife.ca.gov/Conservation/CEQA/Fees

VII. COMMUNITY PLANNING GROUP: Staff provides the decision maker with the recommendation from your locally recognized community planning group. If you have not already done so, please contact Kenneth Malbrough, Chairperson of the Encanto Neighborhoods Community Planning Group, at (619) 843-6721 to schedule your project for a recommendation from the group. If you have already obtained a recommendation from the community planning group, in your resubmittal, if applicable, please indicate how your project incorporates any input suggested to you by the community planning group.

Information Bulletin 620, "Coordination of Project Management with Community Planning Committees" (available at http://www.sandiego.gov/development-services), provides some valuable information about the advisory role the Community Planning Group. Council Policy 600-24 provides standard operating procedures and responsibilities of recognized Community Planning Committees and is available at http://www.sandiego.gov/city-clerk/officialdocs/index.shtml.

VIII. STAFF REVIEW TEAM: Should you require clarification about specific comments from the staff reviewing team, please contact me, or feel free to contact the reviewer directly. The names and telephone numbers of each reviewer can be found on the enclosed Cycle Issues Report.

In conclusion, please note that information forms and bulletins, project submittal requirements, and the Land Development Code may be accessed on line at http://www.sandiego.gov/development-services. Many land use plans for the various communities throughout the City of San Diego are now available on line at http://www.sandiego.gov/planning/community/profiles/index.shtml.

To view project details online, visit: http://www.sandiego.gov/development-services/opendsd/.

Page 6 Abhay Schweitzer May 19, 2017

For modifications to the project scope, submittal requirements or questions regarding any of the above, please contact me prior to resubmittal. I may be reached by telephone at (619) 446-5325 or via e-mail at FTirandazi@sandiego.gov.

Sincerely,

Firouzeh Tirandazi

Development Project Manager

Enclosures:

- 1. Cycle Issues Report
- 2. Submittal Requirements Report

cc: File

Kenneth Malbrough, Chairperson, Encanto Neighborhoods Community Planning Group Reviewing Staff (Assessment letter only)

Bernie Turgeon, Planning Department

THE CITY OF SAN DIEGO **Development Services Department**

5/19/17 5:14 pm Page 1 of 19

L64A-003A

1222 First Avenue, San Diego, CA 92101-4154

Pro	ject	Info	orm	ati	on
-----	------	------	-----	-----	----

Title: Federal Blvd MMCC Project Nbr: 520606

Project Mgr: Tirandazi, Firouzeh (619) 446-5325 ftirandazi@sandiego.gov

Review Information

Cycle Type: 3 Submitted (Multi-Discipline) Submitted: 03/10/2017 Deemed Complete on 03/13/2017

Reviewing Discipline: LDR-Planning Review Cycle Distributed: 03/13/2017 Reviewer: Barreras, Margaret Assigned: 03/16/2017

(619) 446-5430 Started: 04/06/2017 Review Due: 05/17/2017 mbarreras@sandiego.gov

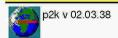
Hours of Review: 5.50 Completed: 05/15/2017 **COMPLETED ON TIME**

Next Review Method: Submitted (Multi-Discipline) Closed: 05/19/2017 The review due date was changed to 05/17/2017 from 04/14/2017 per agreement with customer.

- The reviewer has indicated they want to review this project again. Reason chosen by the reviewer: First Review Issues.
- We request a 2nd complete submittal for LDR-Planning Review on this project as: Submitted (Multi-Discipline).
- The reviewer has requested more documents be submitted.
- . Your project still has 41 outstanding review issues with LDR-Planning Review (all of which are new).
- . Last month LDR-Planning Review performed 87 reviews, 82.8% were on-time, and 50.0% were on projects at less than < 3 complete submittals.

Project Information Issue Cleared? Num **Issue Text** The subject project is located at 6176 Federal Boulevard within the CO-2-1 Zone in the Encanto Neighborbood: Southeastern Community Plan area. The .14 acre site is legally described as Track #2001100, BLk 25, Lot 20 Per Map 2121. Existing on site is a one-story commercial office building. [Information Item - No Response Required] (New Issue) The project is an application for a Conditional Use Permit to establish a Medical Marijuana Consumer Cooperative dispensary within a newly constructed 1955 square-foot commercial building with the proposed demolition of an existing one-story 2086.0 square-foot commercial building on the premises. [Information Item - No Response Required] 3 The existing structure was built in 1951 and therefore has been submitted to and is undergoing a Plan Historic review to determine potential/historic significance. (Info Only, No Response Required). Purview Plan Historic; please refer to this discipline review for more information. (New Issue) The premises is identified within the Commercial Office zone. The purpose and intent of development within this zone is to provide employment uses with limited, complementary retail uses. The zone is intended to apply in large-scale activity centers or in specialized areas where a full range of commercial activities is not desirable. Specifically, the CO-2-1 is intended to accommodate office uses with a neighborhood scale and orientation. Residential development within this zone is prohibited. (New Issue) The land use plan within the Encanto Community Plan, Figure 2-1, identifies Community Commercial-Residential Prohibited land use which is consistent with the City-Wide base zone regulating the premises. (New Issue) Planning determines that the project is not located within 1000 linear feet of a Resource or Population-based park typically located within close proximity to residential areas intended to serve the daily recreational and leisure needs of neighborhoods and communities. Utilizing the graphic scale found on Figure 7-1 of the Encanto Community Plan (ECP), staff verifies that a distance between the Emerald Hills Neighborhood Park to Federal Blvd MMCC isgreater than 1500 linear feet measured between property lines. Reference Separately Regulated Uses, SDMC Section 141.0504(a). (New Issue) Permits Issue Cleared? Num **Issue Text** Medical Marijuana Consumer Cooperatives may be permitted with a Conditional Use Permit decided in accordance with Process Three. [Information Item - No Response Required] (New Issue) A decision on an application for a Conditional Use Permit for the uses listed in Section 126.0303(a) shall be made in accordance with Process Three with the Hearing Officer as the decision maker. The Hearing Officer's decision may be appealed to the Planning Commission in accordance with SDMC 112.0506. [Information Item -No Response Required] (New Issue)

For questions regarding the 'LDR-Planning Review' review, please call Margaret Barreras at (619) 446-5430. Project Nbr: 520606 / Cycle: 3



Issue

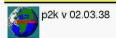
THE CITY OF SAN DIEGO
Development Services Department
1222 First Avenue, San Diego, CA 92101-4154

5/19/17 5:14 pm Page 2 of 19

L64A-003A

Cleared? Num **Issue Text** CUP Findings: Reference SDMC §126.0305 (a) through (d). An application for a Conditional Use Permit may п be approved or conditionally approved only if the decision maker makes the findings for this permit. At the next submittal, provide project support by addressing how the Federal Blvd MMCC makes each CUP finding. (New Issue) MMCC Review Issue Cleared? Num **Issue Text** In accordance with MMCC requirements, the CO-2-1 zone meets the restriction requirement for zones permitted to operate a Medical Marijuana Consumer Cooperative. The effective date for MM Outlets within the CO-2-1 zone with a CUP decided in accordance with Process Three was April 13, 2017 by Ordinance-2017-93. [Information Item - No Response Required] (New Issue) The applicant has provided the required "Affidavit for Medical Marijuana Consumer Cooperatives for CUP." [Information Item - No Response Required] (New Issue) Provide a 1000 foot radius map spreadsheet for those businesses within 1000 linear feet of Federal Blvd MMCC to verify prohibited uses as specified within SDMC 141.0504. (New Issue) The subject site is within the boundaries of City Council District 4. Only four Medical Marijuana Consumer Cooperatives are permitted per City Council District. Currently, there are no approved MMCC's within Council District 4. With no approved MMCCs in the vicinity, the 1000 linear feet prohibition is currently not an issue. [Information Item - No Response Required] (New Issue) Residential Zone: Federal Blvd is the PROW between the subject site and the residential zone RS-1-7. Federal Blvd is not considered a barrier impeding direct physical access between MMCC and residential zone. The applicant submits Sheet A103, a Site Plan showing a proposed "Irrevocable Offer of Dedication" which Planning determines may satisfy the code requirement for a separation of 100' if supported by LDR Engineering. Without the 10' or greater dedication, Planning will not support this project. [Continued] (New Issue) Major Issue:LDR Engineering requires a ROW dedication to create a 10 ft curb to PL distance." Additional dedication by Transportation may also be requested but has not yet been determined. In accordance with Section 113.0225(a)(2) a 100 ft separation distance from the RS-1-7 zone to the pre-dedication PL for Federal MMCC does not exist. Also, a ROW dedication > than the 10' C to PL reqmt is shown (Ref. A102). Planning defers to Engineering & Transportation for dedication requirements after which the separation distance can be determined. (New Issue) MMCC Conditions: The architect has incorporated SDMC Conditions. The following conditions are also taken from SDMC, however, Planning could not locate on the Exhibit (include): (j) Deliveries shall be permitted as an accessory use only from marijuana outlets with a valid Conditional Use Permit unless otherwise allowed pursuant to the Compassionate Use Act of 1996. (New Issue) (k) The marijuana outlet, adjacent public sidewalks, and areas under the control of the marijuana outlet, shall be maintained free of litter and graffiti at all times. (New Issue) (I) The marijuana outlet shall provide daily removal of trash, litter, and debris. Graffiti shall be removed from the premises within 24 hours. (New Issue) (m) Consultations by medical professionals shall not be a permitted accessory use at a marijuana outlet. (New 20 Additional Planning Commission Conditions for Incorporation into Permit: The following are optional security conditions in accordance with requirements of Planning Commission. Please advise Planning should you object to any of these conditions. (New Issue) Security shall include operable cameras and a metal detector to the satisfaction of Development Services Department. This facility shall also include alarms and two armed security guards to the extent the possession of a firearm is not in conflict with 18 U.S.C. § 922(g) and 27 C.F.R § 478.11. Nothing herein shall be interpreted to require or allow a violation of federal firearms laws. The security guards shall be licensed by the State of California. [Continued] (New Issue) One security guard must be on the premises 24 hours a day, seven days a week, the other must be present during business hours. The security guards should only be engaged in activities related to providing security for the facility, except on an incidental basis. The cameras shall have and use a recording device that maintains the records for a minimum of 30 days. (New Issue) The Owner/Permittee shall install bullet resistant glass, plastic, or laminate shield at the reception area to protect employees. (New Issue) The Owner/Permittee shall install bullet resistant armor panels or solid grouted masonry block walls, designed by a licensed professional, in common areas with other tenants, reception area, and vault room. (New Issue) Other Correction: See G002 and revise Issue 14 zone from IS-1-1 to CO-2-1. (New Issue) CO-2-1 Dev Reg Review Issue Cleared? Num Issue Text

For questions regarding the 'LDR-Planning Review' review, please call Margaret Barreras at (619) 446-5430. Project Nbr: 520606 / Cycle: 3



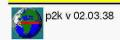
THE CITY OF SAN DIEGO Development Services Department 1222 First Avenue, San Diego, CA 92101-4154

5/19/17 5:14 pm Page 3 of 19

L64A-003A

	<u>issue</u>	
Cleared?	<u>Num</u>	Issue Text
	26	Reference Table 131-05D Development Regulation Review for the CO Zones Front Setback: 10' Minimum with a 25' Maximum Front Setback. Two code sections apply which are provided
		as:
		1. [See Section 131.0543(a)]; 2. Footnote 2: See section 131.0543(a)(2).
		The front setback is incorrectly applied. See Diagram 131-05B which illustrates how this code section shall be applied. Revise your design to demonstrate the maximum setback applied to 70 percent of the street frontage with the remaining 30 percent not required to observe the maximum setback (New Issue)
	27	Required Side Yard: To be reviewed following the revision of the project required by Issue above (#26). Shown correctly under Zoning Information. (New Issue)
	28	Rear Yard Setback: To be reviewed following the revision of the project required by Issue above (#26). Shown correctly under Zoning Information, Sheet G001. (New Issue)
	29	Structure Height: 45'. Proposal: 13'. No issues.
	30	(New Issue) Coverage: N/A. (New Issue)
		F.A.R.: .75. Incorrectly provided at .80. Make all necessary calculation changes and apply as necessary.
		(New Issue)
	32	Ground Floor Height: Applies. Reference SDMC 131.0548 and demonstrate compliance on elevations per code and cite this code section.
		(New Issue)
	33	Building Articulation: Applies: Planning unable to verify compliance, Reference SDMC 131.0554. Clarify
	34	conformance with notes on plans or revise to demonstrate conformance. (New Issue) Street Yard Restriction: N/A. (New Issue)
		Refuse and Recyclable Storage: Demonstrated on Sheet A102. The location of refuse/recyclables may change with revisions to the location of the structural footprint as requested under Issue #26. (New Issue) Transparency: Applies. See Section 131.0552 and demonstrate compliance.
		(New Issue)
	37	Loading Dock and Overhead Door Screening Regulations: Applies. See Section 142.1030 and apply after revisions to structural footprint have been performed.
🖰 Genera	l Plan	(New Issue) and Community Pla
	Issue	
		Issue Text
	30	Policy guidance is provided by the GP and CP for commercial uses. Please consider the following elements in your next submittal:
		1. Development of new infill buildings should take into account green building practices and sustainability; 2. Designing for defensible space;
		3. Incorporate Urban Design policy as it relates to character and identity of the existing urban form, including public spaces and village design, neighborhood and community gateways and linkages, building types and massing, streetscape and pedestrian orientation, and other unique aspects of the Encanto community.
	30	(New Issue) Staff defers review of land use based upon incomplete information provided within this first review. (New Issue)
<u>⇒</u> Signs		Stan delets review of land use based upon mountplete information provided within this instreview. (New issue)
Cleared?	<u>Issue</u> Num	Issue Text
	40	See SDMC 141.0614 MMCC signage requirements under permit Conditions. [Information Item - No Response
	41	Required] (New Issue) Signage shall be in conformance with Land Development Code Chapter 12, Article 9, Division 8 (Sign Permit
_		Procedures) and Chapter 14, Article 2, Division 12 (Sign Regulations). [Information Item - No Response Required] (New Issue)

For questions regarding the 'LDR-Planning Review' review, please call Margaret Barreras at (619) 446-5430. Project Nbr: 520606 / Cycle: 3



THE CITY OF SAN DIEGO **Development Services Department**

5/19/17 5:14 pm Page 4 of 19

L64A-003A

1222 First Avenue, San Diego, CA 92101-4154

	iew			

Cycle Type: 3 Submitted (Multi-Discipline) Submitted: 03/10/2017 Deemed Complete on 03/13/2017

Reviewing Discipline: LDR-Environmental Cycle Distributed: 03/13/2017

Reviewer: Mc Pherson, Anna Assigned: 03/14/2017 (619) 446-5276 Started: 04/07/2017

> amcpherson@sandiego.gov Review Due: 04/14/2017

Hours of Review: Completed: 04/14/2017 **COMPLETED ON TIME** 1.00

Next Review Method: Submitted (Multi-Discipline) Closed: 05/19/2017

- The reviewer has indicated they want to review this project again. Reason chosen by the reviewer: First Review Issues.
- We request a 2nd complete submittal for LDR-Environmental on this project as: Submitted (Multi-Discipline).
- The reviewer has requested more documents be submitted.
- Your project still has 9 outstanding review issues with LDR-Environmental (all of which are new).
- . Last month LDR-Environmental performed 100 reviews, 90.0% were on-time, and 44.3% were on projects at less than < 3 complete submittals.

Project Scope

<u>Issue</u>

Cleared? Num **Issue Text**

The proposed project is a Conditional Use Permit (CUP) for a Medical Marijuana Consumer Cooperative (MMCC) at 6176 Federal Boulevard. The applicant is proposing to demolish the existing approximately 2,087 square foot building and construct and operate a proposed MMCC within a new 1,955 square-foot building on a 6,049 square-foot. lot. The project is designated for commercial office uses in the Encanto Community Plan. It is zoned CO-2-1. (New Issue)

Project Issues

Engineering

Issue

Cleared? Num Issue Text

LDR- Engineering has requested delineation of the pedestrian access to the front entrance and is requiring the project to replace the driveway consistent with City standards. The project will also require a Preliminary Drainage Study and a Water Quality Study. (New Issue)

₱ GHG

П

Issue

Cleared? Num **Issue Text**

> EAS received a CAP Consistency Checklist for the project. It is filled out incorrectly. All questions must be answered Yes or N/A with an explanation provided regarding why a measure is non applicable. Also, the CAP Checklist was updated as of February 2017. Please submit a revised checklist with the next cycle. If you have questions or require assistance completing the checklist, please contact Anna McPherson at 619-446-5276. (New Issue)

Cultural Resources

Issue

Cleared? Num **Issue Text**

Plan-Historic has requested additional information to assist in a determination regarding the potential for the existing stucture to be a historic resource. EAS will coordinate with staff upon receipt of this information. (New Issue)

Geology

Issue

Cleared? Num **Issue Text**

Geology staff has requested submittal of a Geotechnical Report with the next review cycle. (New Issue)

Paleontological Resources

Issue

Cleared? Num Issue Text

Please clarify the total amount of excavation for the entire project including the maximum depth of cut on the Grading Plan. If no grading is proposed, please state so. Until this information is clarified on the grading plan, EAS cannot address paleontological resources. (New Issue)

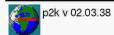
LDR-Planning

Issue

Cleared? Num

EAS will coordinate with LDR-Planning regarding MMCC Ordinance issues and project community plan consistency. (New Issue)

For questions regarding the 'LDR-Environmental' review, please call Anna Mc Pherson at (619) 446-5276, Project Nbr: 520606 / Cycle: 3



THE CITY OF SAN DIEGO
Development Services Department
1222 First Avenue, San Diego, CA 92101-4154

5/19/17 5:14 pm Page 5 of 19

L64A-003A

▶ LDR- Landscape

Issue

Cleared? Num Issue Text

8 Landscape staff has requested additional information regarding amount and type of landscaping. (New Issue)

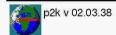
☐ Determination

Issue

Cleared? Num Issue Tex

9 All disciplines have also requested plan revisions. Until all requested information is submitted and all issues are cleared, EAS is unable to make an environmental determination. Please be aware that the environmental review may change in response to any project changes and/or new information. Additionally, the new information may lead to the requirement of new and/or additional technical studies. (New Issue)

For questions regarding the 'LDR-Environmental' review, please call Anna Mc Pherson at (619) 446-5276. Project Nbr: 520606 / Cycle: 3



THE CITY OF SAN DIEGO **Development Services Department**

5/19/17 5:14 pm Page 6 of 19

L64A-003A

1222 First Avenue, San Diego, CA 92101-4154

Review Information

Cycle Type: 3 Submitted (Multi-Discipline) Submitted: 03/10/2017 Deemed Complete on 03/13/2017

Reviewing Discipline: LDR-Engineering Review Cycle Distributed: 03/13/2017 Reviewer: Tamares, Jeff

Assigned: 03/13/2017 Started: 04/05/2017 (619) 446-5119

jtamares@sandiego.gov Review Due: 05/17/2017

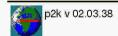
Hours of Review: 6.00 Completed: 05/15/2017 **COMPLETED ON TIME**

Next Review Method: Submitted (Multi-Discipline) Closed: 05/19/2017 . The review due date was changed to 05/17/2017 from 04/14/2017 per agreement with customer.

- The reviewer has indicated they want to review this project again. Reason chosen by the reviewer: First Review Issues.
- We request a 2nd complete submittal for LDR-Engineering Review on this project as: Submitted (Multi-Discipline).
- The reviewer has requested more documents be submitted.
- Your project still has 24 outstanding review issues with LDR-Engineering Review (all of which are new).
- . Last month LDR-Engineering Review performed 80 reviews, 93.8% were on-time, and 42.1% were on projects at less than < 3 complete submittals.

🗁 1st Rev	iew	
0110	Issue	Towns Touri
<u>Cleared?</u> □	1	Issue Text The Engineering Review Section has reviewed the subject development and have the following comments that need to be addressed prior to a Public Hearing. Upon resubmittal, we will complete our review of the Conditional Use Permit.
	2	(New Issue) The San Diego Water Board adopted Order No. R9-2013-0001, NPDES No. CAS0109266, National Pollutant Discharge Elimination System (NPDES) Permit and Waste Discharge Requirements for Discharges from the Municipal Separate Storm Sewer Systems (MS4s) Draining the Watersheds within the San Diego Region. This project will be required to adhere to the City of San Diego Storm Water Standards in effect at the time of approval of ministerial permit. The current Storm Water Development Regulations became effective on February 16, 2016 and this project will be subject to those regulations.
	3	(New Issue) Revise the Site Plan. Show the existing and proposed grading contours and spot elevations. Add a Grading Data Table with cut/fill and import/export quantities, plus the depths of cut and fill. If the quantity is ZERO, add that value to the required Data Table. Add surface drainage flow patterns and slope gradient, and the collection and discharge points for all site and roof drains.
	4	(New Issue) Revise the Site Plan Sheet A102. Add the source, date and MSL datum of the required topography.
	5	(New Issue) Revise the Site Plan Sheet A102 and Topographic Survey sheet 1. Add a Bench Mark per the City of San Diego Vertical Control Book. Include the elevation and required MSL Datum.
	6	(New Issue) On the plan view of the Site Plan Sheet A102 and Topographic Survey sheet 1, please call out the onsite legal description and the legal descriptions of all adjacent properties.
	7	(New Issue) Show the public right-of-way for all existing streets adjacent the project and the street names. Show full limits including both sides of the street and include right-of-way widths. Show all proposed or existing improvements including curb and gutter, sidewalks, street lights, utilities, medians, centerline of right-of-way, and all driveways within the property boundary. Please label and/or include in legend.
	8	(New Issue) Please revise the Site Plan, sheet A102, to show the curb to property line, curb to centerline, property line to property line distances, and width of sidewalk for Federal Blvd.
	9	(New Issue) Show existing and proposed finished pad and floor elevations on the site plan A102.
		(New Issue)

For questions regarding the 'LDR-Engineering Review' review, please call Jeff Tamares at (619) 446-5119. Project Nbr: 520606 / Cycle: 3

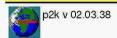


THE CITY OF SAN DIEGO Development Services Department 1222 First Avenue, San Diego, CA 92101-4154 5/19/17 5:14 pm Page 7 of 19

L64A-003A

Cleared?	<u>Issue</u> <u>Num</u>	Issue Text
	10	
	11	(New Issue) Submit a Preliminary Drainage Study which addresses the existing and proposed storm water run-off and discharge locations for the project site.
	12	(New Issue) The applicant did not submit the current Storm Water Requirements Applicability Checklist dated October 2016. Submit a revised checklist on the next submittal.
	13	(New Issue) The project is a Standard Development Project subject to Site Design and Source Control BMPs. Submit a Water Quality Study that Identifies Pollutants from the Project Area and addresses how the 8 possible Low Impact Development (LID) BMPs and 6 possible Source Control BMPs have been incorporated into the project.
	14	(New Issue) If any of the 14 possible BMPs have not been used in the project design, add a discussion in the report why the omitted BMPs are not feasible or not applicable. Please Note: A Water Quality Study is required, not a SWQMP. For an example of a Water Quality Study - 2016, contact my office at jtamares@sandiego.gov
	15	(New Issue) City's Storm Water Standards are available online at: https://www.sandiego.gov/stormwater/regulations
	16	(New Issue) Revise the site plans to show the dedication necessary to create a 10 foot curb to property line distance on Federal Boulevard. Engineering Review will not support additional right of way dedication that is more than City standard requires. Transportation Development will determine if additional right of way is required. (New
	17	Issue) Revise the Site Plan A102. If the existing water service and sewer lateral will be used, add a note that states: The existing water and sewer services will remain. If new services are required: Show the Water and Sewer Mains, including the new laterals that serve the project. Call out the City Improvement Plan numbers. A search of City Records by your office may be required.
	18	(New Issue) Please show the pedestrian path of travel from the public sidewalk to the project entrance.
	19	(New Issue) Revise the Site Plan A102 to call out the new 24' wide driveway will be constructed to current City standards. Please show the sidewalk transitions per SDG-159.
	20	(New Issue) Revise the Site Plan A102 to show new City standard curb, gutter, and sidewalk where the existing driveway is located.
	21	(New Issue) Add the visibility area triangles, per San Diego Municipal Code Diagram 113-02SS, at the driveway on Federal Blvd. For the driveway, show the visibility areas on private property which shall extend 10 feet inward along the driveway and along the property line. Add a note that states: No obstruction including solid walls in the visibility area shall exceed 3 feet in height. Plant material, other than trees, within the public right-of-way that is located within visibility areas shall not exceed 24 inches in height, measured from the top of the adjacent curb.
	22	(New Issue) Revise the Site Plan Sheet A1. Add a note that states: Prior to the issuance of any construction permit, the Owner/Permittee shall incorporate any construction Best Management Practices necessary to comply with Chapter 14, Article 2, Division 1 (Grading Regulations) of the San Diego Municipal Code, into the construction plans or specifications.
	23	(New Issue) Revise the cover sheet G001. In lieu of the Storm water notes for construction BMPs, Add a note that states: Prior to the issuance of any construction permit the Owner/Permittee shall submit a Water Pollution Control Plan (WPCP). The WPCP shall be prepared in accordance with the guidelines in Part 2 Construction BMP Standards Chapter 4 of the City's Storm Water Standards.
		(New Issue)

For questions regarding the 'LDR-Engineering Review' review, please call Jeff Tamares at (619) 446-5119. Project Nbr: 520606 / Cycle: 3




THE CITY OF SAN DIEGO Development Services Department 1222 First Avenue, San Diego, CA 92101-4154 5/19/17 5:14 pm Page 8 of 19

L64A-003A

	Cleared?	Num	Issue Text
		24	Additional comments may be recommended pending further review of any redesign of this project. These comments are not exclusive. Should you have any questions or comments, please call Jeff Tamares at 619 446-5119.
d			(New Issue)

For questions regarding the 'LDR-Engineering Review' review, please call Jeff Tamares at (619) 446-5119. Project Nbr: 520606 / Cycle: 3



THE CITY OF SAN DIEGO **Development Services Department** 1222 First Avenue, San Diego, CA 92101-4154

5/19/17 5:14 pm Page 9 of 19

L64A-003A

Review Information

Submitted: 03/10/2017

Deemed Complete on 03/13/2017

Reviewing Discipline: LDR-Transportation Dev Reviewer: Khaligh, Kamran

Cycle Distributed: 03/13/2017 Assigned: 03/14/2017

(619) 446-5357

Cycle Type: 3 Submitted (Multi-Discipline)

Started: 04/11/2017

khalighK@sandiego.gov

Review Due: 04/11/2017

Hours of Review: 5.00

Completed: 04/11/2017

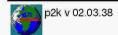
COMPLETED ON TIME

Next Review Method: Submitted (Multi-Discipline) Closed: 05/19/2017 . The review due date was changed to 05/17/2017 from 04/14/2017 per agreement with customer.

- The reviewer has indicated they want to review this project again. Reason chosen by the reviewer: First Review Issues.
- We request a 2nd complete submittal for LDR-Transportation Dev on this project as: Submitted (Multi-Discipline).
- The reviewer has requested more documents be submitted.
- Your project still has 5 outstanding review issues with LDR-Transportation Dev (all of which are new).
- . Last month LDR-Transportation Dev performed 47 reviews, 91.5% were on-time, and 39.0% were on projects at less than < 3 complete submittals.

₱ 4/17 Review: Issue Cleared? Num Issue Text PROJECT-The proposed project is a Conditional Use Permit (CUP) for a Medical Marijuana Consumer Cooperative (MMCC) at 6176 Federal Boulevard. Applicant is proposing to demolish the existing approximately 2,087 sq. ft. building and operate the proposed MMCC within a new 1,955 sq. ft. building on a 6,049 sq. ft. lot in CO-2-1 zone within Encanto Community Plan Area based on the submitted plans. (New Issue) TRIP GENERATION-The proposed 1,955 sq. ft. MMCC is expected to generate approximately 78 average weekday trips (ADT), with 2 AM peak hour trips and 7 PM peak hour trips based on the rate of 40 ADT/1000 sq. ft. A transportation impact analysis is not required. To estimate the existing trips to this site, please identify all the existing uses, their size, and occupancy on the plans. (New Issue) PARKING EXEMTION ON LOTS LESS THAN 10,000 SQ. FT.-Section 142.0540(a) and Table 142-05H of SDMC allow exemptions to the parking regulations for commercial uses on lots less than 10,000 sq. ft. in size that existed prior to January 1, 2000. This section has two provisions for small lots with and without alley access. Such lots without alley access would not have any parking requirements. Accordingly, based on current regulations, there is no parking requirement for commercial uses on the 7,361sq. ft. lot. (New Issue 4 PLANS/PARKING- The minimum parking stall dimensions and aisle width should comply with the SDMC section 142.0560. Parking aisles that do not provide through circulation shall provide a turnaround area at the end of the aisle that is clearly marked to prohibit parking and that has a minimum area equivalent to a parking space per SDMC 142.0560(d)(3). Please revise plans to provide and call out this requirement. (New Issue) FRONTAGE-Plans should show and dimension the existing versus the proposed property lines to curb lines distances, sidewalk and its width on the fronting street. A typical street cross-section drawing with dimensions should also be included on the plans. (New Issue)

For questions regarding the 'LDR-Transportation Dev' review, please call Kamran Khaligh at (619) 446-5357. Project Nbr: 520606 / Cycle: 3



THE CITY OF SAN DIEGO Development Services Department 1222 First Avenue, San Diego, CA 92101-4154

5/19/17 5:14 pm Page 10 of 19

L64A-003A

Review Information

Cycle Type: 3 Submitted (Multi-Discipline) Submitted: 03/10/2017 Deemed Complete on 03/13/2017

Reviewing Discipline: Community Planning Group Cycle Distributed: 03/13/2017

Reviewer: Tirandazi, Firouzeh Assigned: 04/19/2017 (619) 446-5325 Started: 04/19/2017

ftirandazi@sandiego.gov Review Due: 04/11/2017

Hours of Review: 0.20 Completed: 04/19/2017 COMPLETED LATE

Next Review Method: Submitted (Multi-Discipline) Closed: 05/19/2017

- . The review due date was changed to 05/17/2017 from 04/14/2017 per agreement with customer.
- . The reviewer has indicated they want to review this project again. Reason chosen by the reviewer: First Review Issues.
- . We request a 2nd complete submittal for Community Planning Group on this project as: Submitted (Multi-Discipline).
- . The reviewer has requested more documents be submitted.
- . Your project still has 2 outstanding review issues with Community Planning Group (all of which are new).
- . Last month Community Planning Group performed 55 reviews, 45.5% were on-time, and 45.5% were on projects at less than < 3 complete submittals.

| Issue | Cleared? | Num | Issue Text

☐ 1 Please contact the Chair for the Encanto Neighborhoods Community Planning Group, (as identified in the assessment letter) to make arrangements to present your project for review at their next available meeting. This Community Planning Group is officially recognized by the City as a representative of the community, and an advisor to the City in actions that would affect the community. The Development Services Department has notified the group of your request and has sent them a copy of your project plans and documents. (New Issue)

Encanto

<u>Issue</u> <u>Cleared? Num Issue Text</u>

2 Please contact the Chair for the Encanto Neighborhoods Community Planning Group, (as identified in the assessment letter) to make arrangements to present your project for review at their next available meeting. This Community Planning Group is officially recognized by the City as a representative of the community, and an advisor to the City in actions that would affect the community. The Development Services Department has notified the group of your request and has sent them a copy of your project plans and documents. (New Issue)

For questions regarding the 'Community Planning Group' review, please call Firouzeh Tirandazi at (619) 446-5325. Project Nbr: 520606 / Cycle: 3



THE CITY OF SAN DIEGO **Development Services Department**

5/19/17 5:14 pm Page 11 of 19

1222 First Avenue, San Diego, CA 92101-4154 L64A-003A

Review Information

Cycle Type: 3 Submitted (Multi-Discipline) Submitted: 03/10/2017 Deemed Complete on 03/13/2017

Reviewing Discipline: BDR-Structural Cycle Distributed: 03/13/2017 Reviewer: Shadyab, Mehdi Assigned: 03/22/2017

(619) 446-5067 Started: 03/30/2017

mshadyab@sandiego.gov Review Due: 04/11/2017

Hours of Review: 2.00 Completed: 03/30/2017 **COMPLETED ON TIME**

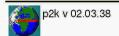
Next Review Method: Submitted (Multi-Discipline) Closed: 05/19/2017

- . The review due date was changed to 05/17/2017 from 04/14/2017 per agreement with customer.
- We request a 2nd complete submittal for BDR-Structural on this project as: Submitted (Multi-Discipline).
- The reviewer has requested more documents be submitted.
- Your project still has 12 outstanding review issues with BDR-Structural (all of which are new).
- . Last month BDR-Structural performed 1251 reviews, 93.4% were on-time, and 85.6% were on projects at less than < 3 complete submittals.

Preliminary Review Comments

- i iciliiii	iner y Ft	eview Comments
	Issue	
Cleared?	Num	Issue Text
	1	City of San Diego Building Code: Construction permit applications submitted and Deemed Complete on or after January 1, 2017 are required to comply with the new 2016 edition of State of California building codes, as well as adopted local amendments published in the San Diego Municipal Code. (New Issue)
	2	
		services provided by design professionals (architects, engineers, land use attorneys, code consultants, etc.). Through preliminary review, you can obtain general information on the regulations with which your project must comply and obtain interpretations on how the City will apply code provisions to specific situations. For detailed information please refer to Information Bulletin 513. (New Issue)
	3	
		responses to the specific questions asked. They are NOT to be construed as a complete list of corrections or a complete list of issues.
		Plans for recheck and responses to issues under this preliminary review need not be submitted and recheck will not be performed. (New Issue)
	4	Sheet G001: Project Information: Proposed occupancy classification specified as "B" is not correct. The
		display, sale, and stock of marijuana, a merchandise, is classified as M-occupancy. Please see Section 309.
		The aggregate areas of "Storage" and "Processing" is greater than 10% x 1955 = 195.5 sq ft Therefore not considered as Incidental Uses as per CBC, Sec. 509. These spaces shall be classified as S-occupancy.
		Aggregate Office + Safe floor areas is less than 195.5 sq ft. therefore incidental use. This building shall be
		analyzed as a M/S mixed occupancy classification.
П	5	Revise plan. (New Issue) Site Accessibility: The accessible parking space shall be van-accessible complying with Sec. 11B-208.2.4.
	3	(New Issue)
	6	Site Accessibility: Site arrival point: An accessible route from public street and side walk to the primary entry of the facility shall be provided. CBC, Section 11B-206. Plan as shown does not provide this required accessible route and therefore is not code compliant. Revise plan. (New Issue)
	7	Site Accessibility: Show width, running slope, cross-slope, and surface finish of accessible routes on plan
		complying with applicable provisions of Sec. 11B-Division 4. Plans as shown do not specify these required information. (New Issue)
	8	EV-Charging Stations: Construction shall comply with Section 5.106.5.3.1 or Section 5.106.5.3.2 of the 2016 California Green Building Standards Code (CGBSC) to facilitate future installation of Electric Vehicle Supply
		Equipment (EVSE). When EVSE(s) is/are installed, it shall be in accordance with the governing California Building Code, and the California Electrical Code as specified in Section 5.106.5.3 of Chapter 5 of the CGBSC
		[Nonresidential Mandatory Measures]. This information must be shown and identified on plans. (New Issue)
	9	Accessible EVCS: Provide one van-accessible parking space with loading/unloading access aisle for EVCS.
		Please see Section 11B-228.3 and 11B-812. Note that, this van-accessible EVCS is required in addition to the required van-accessible parking space. Show this required accessible EVCS parking space with its access
		aisle and other associated specifications on plans. (New Issue)
	10	Site Accessibility: Sheet A102: Show detectable warning along the entire length of the 'Entry Walkway'
	11	complying with Section 11B-247.1.2.5. The "Entry Walkway" adjoins the parking vehicular way. (New Issue) Parapets: Sheet A201: Provide 30 inches high parapets on the exterior walls of the building located on or
Ц		adjacent to property lines on three-sides complying with the applicable provisions of Sec. 705.11. Plan as
_	16	shown is not code compliant. Revise plan. (New Issue)
	12	/// End of Preliminary Review Comments. (New Issue)

For questions regarding the 'BDR-Structural' review, please call Mehdi Shadyab at (619) 446-5067. Project Nbr: 520606 / Cycle: 3



THE CITY OF SAN DIEGO Development Services Department 1222 First Avenue, San Diego, CA 92101-4154

5/19/17 5:14 pm Page 12 of 19

L64A-003A

Review Information

Cycle Type: 3 Submitted (Multi-Discipline) Submitted: 03/10/2017 Deemed Complete on 03/13/2017

Reviewing Discipline: Fire-Plan Review Cycle Distributed: 03/13/2017

Reviewer: Sylvester, Brenda Assigned: 03/16/2017 (619) 446-5449 Started: 04/13/2017

bsylvester@sandiego.gov Review Due: 04/11/2017

Hours of Review: 0.50 Completed: 04/13/2017 COMPLETED LATE

Next Review Method: Submitted (Multi-Discipline) Closed: 05/19/2017

- . The review due date was changed to 05/17/2017 from 04/14/2017 per agreement with customer.
- . We request a 2nd complete submittal for Fire-Plan Review on this project as: Submitted (Multi-Discipline).
- . The reviewer has requested more documents be submitted.
- . Last month Fire-Plan Review performed 25 reviews, 40.0% were on-time, and 77.3% were on projects at less than < 3 complete submittals.


Fire Department Issues

<u>Issue</u>

Cleared? Num Issue Text

1 No corrections or issues based on this submittal. (New Issue)

For questions regarding the 'Fire-Plan Review' review, please call Brenda Sylvester at (619) 446-5449. Project Nbr: 520606 / Cycle: 3



THE CITY OF SAN DIEGO Development Services Department 1222 First Avenue, San Diego, CA 92101-4154

5/19/17 5:14 pm
TY OF SAN DIEGO Page 13 of 19
nt Services Department

L64A-003A

Review Information

Cycle Type: 3 Submitted (Multi-Discipline) Submitted: 03/10/2017 Deemed Complete on 03/13/2017

Reviewing Discipline: LDR-Geology Cycle Distributed: 03/13/2017

Reviewer: Mills, Kreg Assigned: 03/15/2017 (619) 446-5295 Started: 04/06/2017

Kmills@sandiego.gov Review Due: 04/11/2017

Hours of Review: 2.00 Completed: 04/06/2017 COMPLETED ON TIME

Next Review Method: Submitted (Multi-Discipline) Closed: 05/19/2017

- . The review due date was changed to 05/17/2017 from 04/14/2017 per agreement with customer.
- . The reviewer has indicated they want to review this project again. Reason chosen by the reviewer: First Review Issues.
- . We request a 2nd complete submittal for LDR-Geology on this project as: Submitted (Multi-Discipline).
- . The reviewer has requested more documents be submitted.
- . Your project still has 7 outstanding review issues with LDR-Geology (all of which are new).
- . Last month LDR-Geology performed 87 reviews, 82.8% were on-time, and 77.0% were on projects at less than < 3 complete submittals.

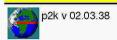
520606-3 (4/6/2017)

REFERENCES:

Issue

Cleared?	Num	<u>Issue Text</u>
	1	Development Plans, 6176 Federal Boulevard, San Diego, California 92114, prepared by Techne, dated
		February 22, 2017 (their project no. 1626); Topographic Survey prepared by Lundstrom Engineering and Surveying, Inc., dated October 18, 2016 (their file no. L222-02)
		(New Issue)
COMME	ENTS:	(146.14 1350.6)
	<u>Issue</u>	
Cleared?		Issue Text The project site is leasted in realistic harved extension (OLIC) 22 as about an the Cities Sciencia Safety Study.
	2	The project site is located in geologic hazard category (GHC) 32 as shown on the City's Seismic Safety Study Geologic Hazard Maps. GHC 32 is characterized by a potential for liquefaction and ground failure. Submit a
		geotechnical investigation report that addresses liquefaction potential of the site and potential consequences of soil liquefaction on the proposed project. For information regarding geotechnical reports, consider reviewing
		the City's Guidelines for Geotechnical Reports
		(https://www.sandiego.gov/sites/default/files/legacy/development-services/pdf/industry/geoguidelines.pdf).
	- 1	(New Issue)
	3	The geotechnical investigation report must contain a site-specific geologic/geotechnical map that shows the distribution of fill and geologic units, location of exploratory excavations, location of cross-sections, and
		proposed construction. Circumscribe the limits of anticipated remedial grading on the geologic/geotechnical
		map to delineate the proposed footprint of the project.
	4	(New Issue) The geotechnical investigation report should contain representative geologic/geotechnical cross sections that
ш	278	show the existing and proposed grades, distribution of fill and geologic units, groundwater conditions, and
		proposed construction.
_	-	(New Issue)
	5	The project's geotechnical consultant should provide a conclusion regarding if the proposed development will destabilize or result in settlement of adjacent property or the right of way.
		(New Issue)
	6	The project's geotechnical consultant should provide a statement as to whether or not the site is suitable for the
		intended use.
_	-	(New Issue)
	7	Storm Water Requirements for the proposed conceptual development will be evaluated by LDR-Engineering review. Priority Development Projects (PDPs) may require an investigation of storm water infiltration feasibility
		in accordance with the Storm Water Standards (including Appendix C and D). Check with your LDR-Engineering reviewer for requirements. LDR-Engineering may determine that LDR-Geology review of a
		storm water infiltration evaluation is required.
		(New Issue)
7		

For questions regarding the 'LDR-Geology' review, please call Kreg Mills at (619) 446-5295. Project Nbr: 520606 / Cycle: 3



THE CITY OF SAN DIEGO Development Services Department 1222 First Avenue, San Diego, CA 92101-4154

5/19/17 5:14 pm Page 14 of 19

L64A-003A

₱ 4-11-2017

Review Information

Cycle Type: 3 Submitted (Multi-Discipline) Submitted: 03/10/2017 Deemed Complete on 03/13/2017

Reviewing Discipline: Plan-Historic Cycle Distributed: 03/13/2017

Reviewer: Pekarek, Camille Assigned: 03/13/2017

 viewer:
 Pekarek, Camille
 Assigned:
 03/13/2017

 (619) 236-7173
 Started:
 04/11/2017

CLPekarek@sandiego.gov Review Due: 04/11/2017

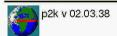
Hours of Review: 0.50 Completed: 04/11/2017 COMPLETED ON TIME

Next Review Method: Submitted (Multi-Discipline) Closed: 05/19/2017

- . The review due date was changed to 05/17/2017 from 04/14/2017 per agreement with customer.
- . The reviewer has indicated they want to review this project again. Reason chosen by the reviewer: First Review Issues.
- . We request a 2nd complete submittal for Plan-Historic on this project as: Submitted (Multi-Discipline).
- . The reviewer has requested more documents be submitted.
- . Your project still has 5 outstanding review issues with Plan-Historic (all of which are new).
- . Last month Plan-Historic performed 322 reviews, 96.6% were on-time, and 96.4% were on projects at less than < 3 complete submittals.

1	<u></u>		
		Issue	Years Tout
	Cleared?		Issue Text
	X	1	The property located at 6176 Federal Boulevard is not an individually designated resource and is not located within a designated historic district. However, San Diego Municipal Code Section 143.0212 requires City staff to review all projects impacting a parcel that contains a structure 45 years old or older to determine whether a potentially significant historical resource exists on site prior to issuance of a permit. (Info Only, No Response Required) (New Issue)
	×	2	During this review buildings are evaluated for eligibility under local designation criteria. The designation criteria and guidelines for their application can be found on the City's website:
	Test	3	http://www.sandiego.gov/planning/programs/historical/pdf/201102criteriaguidelines.pdf (Informational Only; No Response or Action Required) (New Issue)
	×	3	More information regarding this review process can be found in Information Bulletin 580:
	×	4	http://www.sandiego.gov/development-services/pdf/industry/infobulletin/ib580.pdf (Informational Only; No Response or Action Required) (New Issue)
	×	5	If City staff determines after review of these documents that no potentially significant historical resource exists on site, the parcel will be exempt from further historical review for five years from this date unless new information is provided that speaks to the building's eligibility for designation. (Informational Only; No Response or Action Required) (New Issue)
			If City staff determines that a potentially significant historical resource exists on the site, all modifications and additions will be evaluated to determine consistency with the Secretary of the Interior's Standards for Treatment of Historic Properties (Standards). If the proposed project is consistent with the Standards, the permit process may proceed and the parcel will require additional review for all future modifications. (continued) (New Issue)
	×	6	(continued) If the proposed project is not consistent with the Standards, the applicant may redesign the project or prepare a historic report that evaluates the building's integrity and eligibility under all designation criteria. (Informational Only; No Response or Action Required) (New Issue)
	X	7	Staff has reviewed the photos; Assessor's Building Record; water and sewer records; written description of the property and alterations; as well as any available historic photographs; and Sanborn maps. In addition, staff has considered any input received through applicable public noticing and outreach and have made the following determination: (New Issue)
		8	Staff cannot make a determination with the information provided please provide the following documents: (New Issue)
		9	Discretionary projects are required to submit all documentation identified in Information Bulletin 580, Section II.D. Please review the Bulletin and provide all documentation not provided with this submittal, including: (New Issue)

For questions regarding the 'Plan-Historic' review, please call Camille Pekarek at (619) 236-7173. Project Nbr: 520606 / Cycle: 3



THE CITY OF SAN DIEGO Development Services Department 1222 First Avenue, San Diego, CA 92101-4154 5/19/17 5:14 pm Page 15 of 19

L64A-003A

	issue	
Cleared	? Num	Issue Text
	10	
_		Notice of Completion - typically provided as part of a chain of title search. It can also be found at the County Administration Center, 1600 Pacific Highway, Room 103, San Diego CA 92101. Please provide a written statement if a Notice of Completion cannot be located. (New Issue)
	11	
_		Chain of Title - available through title search companies or by conducting research at the County Administration Center. The Chain of Title must be in tabular format, listing the property's conveyance from seller to buyer (with date) since construction (1951) through the present day. Please note that deed copies do not satisfy this requirement. (New Issue)
П	12	
		City Directory listing of occupants - available in the City Directories at the San Diego Public Library, or San Diego Historical Society Archives. The tabular listing of occupants must account for all years from the time of construction to the present. If the property is vacant or not listed for a particular year(s), please note it as such. Please note that copies of directory pages does not satisfy this requirement. (New Issue)

For questions regarding the 'Plan-Historic' review, please call Camille Pekarek at (619) 236-7173. Project Nbr: 520606 / Cycle: 3



THE CITY OF SAN DIEGO **Development Services Department** 1222 First Avenue, San Diego, CA 92101-4154

5/19/17 5:14 pm Page 16 of 19

L64A-003A

Review Information

Cycle Type: 3 Submitted (Multi-Discipline) Submitted: 03/10/2017 Deemed Complete on 03/13/2017

Reviewing Discipline: Plan-Facilities Financing Cycle Distributed: 03/13/2017

Assigned: 03/16/2017 Reviewer: Sheffield, Megan

> Started: 03/22/2017 MSheffield@sandiego.gov Review Due: 04/11/2017

Hours of Review: 2.50 Completed: 05/09/2017 **COMPLETED LATE**

Next Review Method: Submitted (Multi-Discipline) Closed: 05/19/2017

- . The review due date was changed to 05/17/2017 from 04/14/2017 per agreement with customer.
- We request a 2nd complete submittal for Plan-Facilities Financing on this project as: Submitted (Multi-Discipline).
- The reviewer has requested more documents be submitted.

(619) 533-3672

. Last month Plan-Facilities Financing performed 130 reviews, 96.9% were on-time, and 85.3% were on projects at less than < 3 complete submittals.

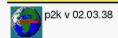
P New Issue Group (2770523)

Issue

Cleared? Num Issue Text

1 Impact fees are not accessed on Conditional Use Permits. (New Issue)

For questions regarding the 'Plan-Facilities Financing' review, please call Megan Sheffield at (619) 533-3672. Project Nbr: 520606 / Cycle: 3



THE CITY OF SAN DIEGO **Development Services Department** 1222 First Avenue, San Diego, CA 92101-4154

5/19/17 5:14 pm Page 17 of 19

L64A-003A

Review Information

Cycle Type: 3 Submitted (Multi-Discipline) Submitted: 03/10/2017 Deemed Complete on 03/13/2017

Reviewing Discipline: PUD-Water & Sewer Dev Cycle Distributed: 03/13/2017

Reviewer: Purdy, Jay Assigned: 03/13/2017 Started: 03/16/2017 (619) 446-5456

JPurdy@sandiego.gov Review Due: 04/11/2017

Hours of Review: 3.00 Completed: 03/16/2017 **COMPLETED ON TIME**

Next Review Method: Submitted (Multi-Discipline) Closed: 05/19/2017

- . The review due date was changed to 05/17/2017 from 04/14/2017 per agreement with customer.
- The reviewer has indicated they want to review this project again. Reason chosen by the reviewer: First Review Issues.
- We request a 2nd complete submittal for PUD-Water & Sewer Dev on this project as: Submitted (Multi-Discipline).
- The reviewer has requested more documents be submitted.
- Your project still has 4 outstanding review issues with PUD-Water & Sewer Dev (all of which are new).
- . Last month PUD-Water & Sewer Dev performed 167 reviews, 95.2% were on-time, and 71.3% were on projects at less than < 3 complete submittals.

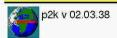
New Jesus Group (2765140)

į	Thew iss	sue Gr	oup (2/65140)
		Issue	
	Cleared?	Num	Issue Text
	×	1	Water and sewer capacity charges will be calculated at the time of building permit issuance. Capacity charges, as well as service and meter size, are determined by the Water Meter Data Card which is completed during the building plan review process. Any questions regarding water and sewer capacity fees should be addressed to Information and Application Services (619-446-5000).
	ĸ	2	(New Issue) [Recommended] All water services to the site (excepting single family domestic service lines, and single family domestic/fire combined service lines where the residential fire sprinkler system utilizes passive purge design) must pass through a private above ground back flow prevention device (BFPD).
	E	3	(New Issue) [Recommended] Please direct any questions you may have regarding the information, comments or conditions contained in this review to Jay Purdy via email at jpurdy@sandiego.gov.
			(New Issue) [Pecempanded]

(New Issue) [Recommended]

➢ New Issue Group (2765166)			
	<u>Issue</u>		
Cleared?	Num	Issue Text	
	4	On the Site Plan (EXHIBIT A), please locate and label all existing and proposed public ROWs, water, sewer, and general utility easements which lie on or adjacent to the property under review. If there are no water, sewer, or general utility easements associated with the property under review, please so state in the Water & Sewer Notes on the Site Plan. If the development will include the abandonment of an existing easement, please make this clear in the easement's label on the Site Plan.	
п	5	(New Issue) On the Site Plan (EXHIBIT A), within that portion of any public ROW or public easement which lies on or adjacent to the property under review, please locate and label all existing and proposed water and sewer facilities both public and private (e.g. mains, meters, services, BFPD's, FH's, CO's, MH's, etc). Please ensure that labels for existing public water and sewer mains include the City const. dwg. ref. #, pipe dia., and pipe material. BFPDs are to be located above ground, on private property, in line with the service, and immediately adjacent to the right-of-way.	
п	6	(New Issue) On the Site Plan (EXHIBIT A), please show and label the existing water service(s) as "TO BE KILLED AT THE MAIN" or "TO BE RETAINED AND REUSED", please also show and label the existing sewer service(s) as "TO BE ABANDONED AT THE PROPERTY LINE" or TO BE RETAINED AND REUSED".	
_	.7	(New Issue) On both the Site Plan (EXHIBIT A) and Landscape Plan, please include the following note: NO TREES OR SHRUBS WHOSE HEIGHT WILL 3' AT MATURITY SHALL BE INSTALLED OR RETAINED WITHIN 5' OF ANY PUBLICLY MAINTAINED WATER FACILITIES OR WITHIN 10' OF ANY PUBLICLY MAINTAINED SEWER FACILITIES.	
		(New Issue)	

For questions regarding the 'PUD-Water & Sewer Dev' review, please call Jay Purdy at (619) 446-5456. Project Nbr: 520606 / Cycle: 3



THE CITY OF SAN DIEGO
Development Services Department
1222 First Avenue, San Diego, CA 92101-4154

5/19/17 5:14 pm Page 18 of 19

L64A-003A

Review Information

Cycle Type: 3 Submitted (Multi-Discipline) Submitted: 03/10/2017 Deemed Complete on 03/13/2017

Reviewing Discipline: LDR-Landscaping Cycle Distributed: 03/13/2017

Reviewer: Neri, Daniel Assigned: 03/15/2017 (619) 687-5967 Started: 04/11/2017

Dneri@sandiego.gov Review Due: 04/11/2017


Hours of Review: 6,00 Completed: 04/11/2017 COMPLETED ON TIME

Next Review Method: Submitted (Multi-Discipline) Closed: 05/19/2017

- . The review due date was changed to 05/17/2017 from 04/14/2017 per agreement with customer.
- . The reviewer has indicated they want to review this project again. Reason chosen by the reviewer: First Review Issues.
- . We request a 2nd complete submittal for LDR-Landscaping on this project as: Submitted (Multi-Discipline),
- . The reviewer has requested more documents be submitted.
- . Your project still has 12 outstanding review issues with LDR-Landscaping (all of which are new).
- . Last month LDR-Landscaping performed 45 reviews, 97.8% were on-time, and 45.2% were on projects at less than < 3 complete submittals.

1st Review - 4/11/2017 <u>Issue</u> Cleared? Num Issue Text Street Trees [142.0409]: Tree species shall be selected from the Neighborhood Street Tree list as shown in the Encanto Community Plan. Acceptable species include: Platanus racemosa, Jacaranda mimosifolia, Callistemon citrinus, and Olea europaea "Swan Hill". (New Issue) 2 Street Yard - Planting Area Provided (Sht. LDP-1): Street Yard planting area required is 923-s.f. and planting area provided is 791-s.f. for a planting area deficit. Applicant has provided a note indicating that the grasscrete area in spaces 7-10 will make up the balance, however it is unclear what the square footage of the grasscrete area is. Please address. Furthermore, the excess planting points provided is only 5-pts which would only allow a 5-sq.ft. reduction in provided planting area. Please clarify. (New Issue) 3 Street Yard - Planting Points Required (Sht. LDP-1): Street Yard calculations for planting points required should read "185": (3690-s.f. x .05-pts/s.f. = 185 pts). (New Issue) Street Yard - Excess Points Provided (Sht. LDP-1): Excess points provided is 6 pts. (190 pts. - 185 pts. = 5 pts.). Please correct. (New Issue) Remaining Yard Calculations (Sht. LDP-1): Please remove "Remaining Yard" header under "Summary of Landscape Calculations." As demonstrated in the diagram, the project provides no Remaining Yard. Remaining Yard Legend (Sht. LDP-1): Due to project observing Zero setback along the North/West/East facades, there is not Remaining Yard 0(as stated in the Landscape Area Diagram). Under the Planting Legend, please remove the heading for "Remaining Yard Area" and incorporate the plant material counts into the "Street Yard" heading. (New Issue) Útilities (Shť. LDP-1): Please show and label sewer/water/storm drain lateral lines in ROW and through site. Vehicular Use Area Protection [142.0406(b)]: All VUA planting areas shall be protected from vehicular damage П by providing a raised curb or wheel stop of at least 6-inches. Please show on plans. (New Issue) VUA Screening [142.0406(c)]: In the planting area adjacent to the ROW, project shall provide shrubs that achieve a minimum height of 30-inches to screen the VUA. Please provide such shrub plantings between the ROW and the VUA. (New Issue) VUA Points provided (Sht. LDP-1): The VUA Planting Points Provided is inconsistent between the Planting Legend Totals and the Calculation Totals. Please address. (New Issue)

For questions regarding the 'LDR-Landscaping' review, please call Daniel Neri at (619) 687-5967. Project Nbr: 520606 / Cycle: 3



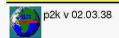
THE CITY OF SAN DIEGO Development Services Department 1222 First Avenue, San Diego, CA 92101-4154

5/19/17 5:14 pm Page 19 of 19

L64A-003A

	IS	ssue	
Cleare	ed? 1	<u>lum</u>	Issue Text
		11	General Note #3 (Sht. LDP-1): Please revise to read:
			"Maintenance: All required landscape areas shall be maintained by owner. Landscape and irrigation areas in the public right-of-way shall be maintained by owner. The landscape areas shall be maintained free of debris and litter, and all plant material shall be maintained in a healthy growing condition. Diseased or dead plant material shall be satisfactorily treated or replaced per the conditions of the permit."
		12	(New Issue) General Note #6 (Sht. LDP-1): Please revise to specify 3-inches of mulch, as required by code, rather than 2-inches.
			(New Issue)

For questions regarding the 'LDR-Landscaping' review, please call Daniel Neri at (619) 687-5967. Project Nbr: 520606 / Cycle: 3



Submittal Requirements

THE CITY OF SAN DIEGO **Development Services Department** 5/19/17 5:11 pm

Page 1 of 1

L64A-001

1222 First Avenue, San Diego, CA 92101-4154

Project Information

Project Nbr: 520606 Title: Federal Blvd MMCC Project Mgr: Tirandazi, Firouzeh (619)446-5325 ftirandazi@sandiego.gov

Review Cycle Information

Review Cycle: 6 Submitted (Multi-Discipline) 05/19/2017 5:05 pm Submitted: Opened:

Due:

Closed:

Required Documents:			
Package Type	Pkg Qty	Document Type	Qty Needed
Drainage/Hydrology Study	2	Drainage Study	2
Climate Action Plan Consistency Checklist	2	Climate Action Plan Consistency Checklist	2
Development Plans	10	Site Development Plans	10
Storm Water	3	Storm Water Req. Applicability Checklist (DS-560)	3
Historic Resource Information	1	Historic Resource Information	1
Geotechnical Reports	2	Geotechnical Investigation Report	2
Medical Marijuana Radius Map/Spreadsheet	2	Medical Marijuana Radius Map/Spreadsheet	2
Water Quality Study	2	Water Quality Study	2